Our community matters

Tidworth Community Area



Welcome

Councillor Chris Williams Chair, Tidworth Area Board





Introduction

Marc Read Community Engagement Manager





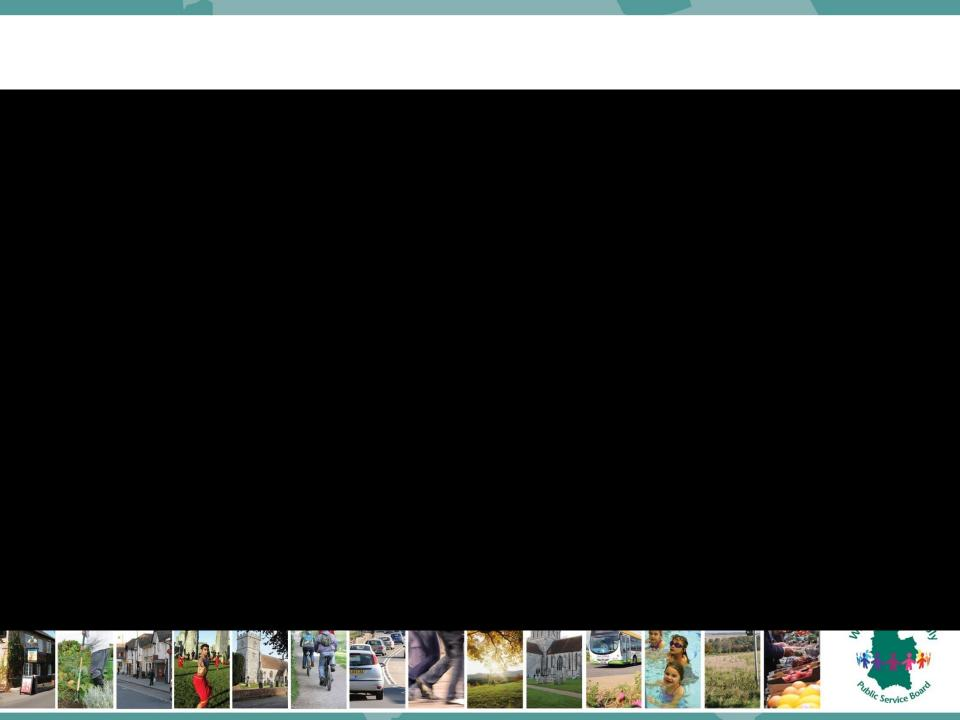
Tonight's programme

- What have we achieved together over the last two years
- What is the data telling us about our community today?
- Session 1 priorities
- Session 2 voting
- Session 3 local action planning
- Close



What have we achieved together over the last two years?





What is the data telling us about our community today?



The Tidworth Community JSA

John Goodall

Consultant in Public Health















































Your Community

Tidworth Community Area

Population

Tidworth Community Area has an estimated population of 20,642 persons



0-17 Yrs

24% of people are aged 17 or below

18-64 Yrs

67% of people are of working age, between 18-64 years

65+ Yrs

Less than 10% of people are aged over 65 years

Life Expectancy

Tidworth Community Area 81 Yrs

Wiltshire 81 Yrs

#

Tidworth Community Area 84 Yrs

Wiltshire 84 Yrs

(2)

Deprivation

4% of Wiltshire residents live in some of the most deprived areas nationally.
No residents in Tidworth Community Area live in areas of high deprivation

30% of Wiltshire residents live in some of the least deprived areas nationally.
49% of residents in Tidworth Community Area live in areas of very low deprivation

(1)

(3)

Health, Wellbeing and Leisure

Tidworth Community Area

Health Improvement

In 2014/15, 28% of 10-11 year olds in Tidworth Community Area were obese or overweight. This is lower than England (33%) yet equates to almost 1 in 3 children in Year 6 (1)





43% of infants in the Community Area were partially or totally breastfed at 6-8 weeks in 2015/16 compared to 50% across Wiltshire (2)

51% of 40-74 year olds offered an NHS Health Check received one 2013/14 - 2015/16 compared to 48% across the county (3)





The incidence of skin cancer in the Community Area, at 33 per 100,000 persons, is above the Wiltshire rate of 28.5 per 100,000

Health Protection

In 2014/15, 88% of 5 year olds in Tidworth Community Area received the second dose of the MMR vaccination. This is below the national coverage target of 95% and the lowest coverage level within all Wiltshire Community Areas (5)





In 2015/16 43% of people at particular risk from the impact of flu and 47% of pregnant women in Tidworth Community Area received the flu vaccination (6)

Mortality

The mortality rate from cardiovascular diseases in under 75 year olds in Tidworth Community Area at 62 per 100,000 persons is higher than that across Wiltshire (53 per 100,000)

'/

(7)

Data Sources: (1) National Child Measurement Programme, 2014/15 (2) Breastfeeding Prevalence at 6-8 Weeks, NHS England, 2015/16 (3) NHS Health Checks, 2013/14 - 2015/16 (4) Incidence of Skin Cancer, National Cancer Registration and Analysis Service, 2011-2014 (5) MMR Vaccination Coverage, Public Health England, 2014/15 (6) Flu Vaccination Coverage, NHS England, 2015/16 (7) Primary Care Mortality Database 2013-2015




Children and Young People

Tidworth Community Area

Children in Need

9.7% of children and people under 20 in Tidworth Community Area live in low income families. This is lower than the Wiltshire average of 10.6% (1)





The rate of 0-18 year olds supported by a Common Assessment Framework (CAF) in Tidworth Community Area in 2015 was 54 per 10,000 compared to 34 per 10,000 across Wiltshire (2)

The rate of 0-25 year olds supported by Children's Social Care (CSC) in Tidworth Community Area in 2016 was 366 per 10,000 compared with 282 per 10,000 throughout Wiltshire (3)

Education and Pupil Achievement



In 2015, the percentage of children achieving level 4 or above in reading, writing and mathematics at the end of primary school was lower in Tidworth Community Area (77%) than across Wiltshire (80%) (4)

In 2015, the percentage of young people achieving 5 or more GCSE's including English and Maths at grades A*-C at the end of secondary school was lower in Tidworth Community Area (50%) than across Wiltshire (61%)



Older People

Tidworth Community Area

Older People



Almost three quarters (72%) of the population over the age of 65 in Tidworth Community Area are at a higher risk of social isolation compared to 35% across Wiltshire (1)



1% of the population in Tidworth Community Area are over the age of 85 years, 37% are males and 63%, females. (4)

86% of persons estimated to have Dementia in Tidworth Community Area have been diagnosed with the condition compared with 67% in Wiltshire (2)

In 2014/15, the rate of hospital admissions due to falls in persons over the age of 65 in Tidworth Community Area (1,937 per 100,000 persons) was higher than in Wiltshire (1,880 per 100,000) (3)



Carers



8 per 1,000 persons under 65 in the Community Area are unpaid carers compared with 11 per 1,000 throughout Wiltshire

36 per 1,000 persons over 65 in the Community Area are unpaid carers compared with 39 per 1,000 in Wiltshire



(5)

Data Sources (1) Map of Loneliness, Age UK, 2015 (2) Dementia Diagnosis Rate, NHS Wiltshire CCG, May 2016 (3) Emergency Hospital Admissions Due to Falls in Persons Over 65 Years, Central and South West Commissioning Support Unit, 2014-15 (4) Persons Known to Carer Support Wiltshire, Carer Support Wiltshire, June 2016



Community Safety

Tidworth Community Area

Safer Communities



In 2015/16, the rate of reported anti social behaviour in Tidworth Community Area was 12 reports per 1,000 persons. This is lower than Wiltshire (19 per 1,000) and is a reduction when compared to 2014/15 (13 per 1,000) (1)

In 2015/16,
over 20 referrals to
Community Resolution, a
mechanism used to manage
cases of anti social
behaviour, were made from
Tidworth Community Area (2)



In 2015/16, the rate of reported domestic abuse in Tidworth
Community Area was 6 incidents per 1,000 persons. This is slightly lower than Wiltshire (7 per 1,000) yet a rise when compared to 2014/15 (4 per 1,000) (3)

Substance Misuse



There are over 1,500 premises licensed to sell alcohol in Wiltshire, 3% of them (44 premises) are in Tidworth Community Area (4)

In 2014/15, rates of alcohol related hospital admissions were similar in Tidworth Community Area (1,920 per 100,000 persons) to that across Wiltshire (1,905 per 100,000) (5)



Road Safety



Reported road traffic collisions in Wiltshire have risen by almost 30% between 2010-2014.

In 2015, 25 road traffic collisions were reported in Tidworth Community Area, the lowest number of RTCs reported across all 20 Community Areas (6)

Data Sources (1) Incidents of Anti Social Behaviour 2014/15 - 2015/16, Wiltshire Police, (2) Referrals to Community Resolution 2015/16, Wiltshire Council (3) Incidents of Domestic Abuse, 2014/15 - 2015/16, Wiltshire Police (4) Number of Licensed Premises, as at 1st July 2016, Wiltshire Council (5) Alcohol Related Hospital Admissions Hospital Admission Data Provided by South, Central and West CSU 2014/15 (6) Road Traffic Collisions, Department for Transport, 2015



Housing

Tidworth Community Area

Local Housing



21.6% of households in Tidworth Community Area are socially rented compared to 14.7% across Wiltshire (1)



Between April 2013 and March 2016, 71 affordable homes were completed in Tidworth Community Area (4)

In September 2016 there were
65 families in Tidworth
Community Area awaiting social
housing.
There is a higher demand for 3
bedroom properties from
persons on the housing register
in this area (26% of requests)
compared to across Wiltshire

(19%)(2)



Between 2014-16, over 400 homes were adapted to help older residents and persons with disabilities live independently in their own homes, less than 2% of these were in Tidworth Community Area (5)



It is estimated that the number of households affected by the 2016 Benefit Cap will be lower in Tidworth Community Area (5 per 10,000 households, than across Wiltshire (19 per 10,000 households) (3)





The average house price in Tidworth Community Area is £205,000,slightly lower than the Wiltshire average of £230,000 (6)

Data Sources (1) Socially Rented Accommodation, Census 2011 (2) Wiltshire Council, September 2016 (3) Wiltshire Council 2015/16 (4) Wiltshire Council April 2013 - March 2016 (5) Wiltshire Council 2014-16 (6) Land Registry Price Paid Data, 2016



Environment

Tidworth Community Area

Wildlife Rich Areas



30% of Tidworth Community
Area is classified as either
as a Site of Scientific
Interest or a County
Wildlife Site. Wiltshire has
168 SSIs and 1,560 County
Wildlife Sites, covering 15%
of the Local Authority Area
(1)

Local Emergency Plan



A community resilience workshop in the Tidworth Community Area brought people together to consider local emergency plans. Since then four local parish plans have been completed (3)

River Quality

In 2015, samples taken from the River Bourne at the monitoring station in Tidworth Community Area were rated as 'poor' by the Environment Agency (2)



Waste and Recycling



In 2015/16, over 890 kgs of waste was collected per household from the East Area Collection Zone incorporating Devizes, Marlborough, Pewsey and Tidworth Community Areas. Almost half of this (48%) was recycled or composted (4)



6














Transport

Tidworth Community Area

Local Roads



In 2015/16, 3% of principal roads (motorways and A roads) in Tidworth Community Area were identified as requiring treatment. This is the same as across Wiltshire over the same time period (3%)



2% of non principal roads
(B roads)
in Tidworth Community Area
were identified as requiring
treatment in 2015/16. This is
lower than throughout Wiltshire
over the same time frame (4%)
(1)

In 2015/16, the cost of resurfacing roads in Tidworth Community Area was £1,764 per km compared to an average of £2,397 per km throughout Wiltshire



Local Traffic

Average daily traffic has increased by almost 4% in Tidworth Community Area since 2007 (2)



(1)



Economy

Tidworth Community Area

Employment



According to a 2014 survey of local businesses, the biggest two employment sectors in Tidworth Community Area are hospitality and education (1)

0.5% of people of working age in Tidworth Community Area receive Jobseekers Allowance.
This is lower than both Wiltshire (0.8%) and England (1.8%) (2)



18-24

0.2% of people aged 18- 24
years in Tidworth
Community Area receive
Jobseekers Allowance.
This is lower than
Wiltshire (1.7%) and
England (2.5%)
62% of this group are
young women (2)

Retail

75% of units in Tidworth Community Area are shops - this does not include restaurants, pubs, or professional services



(3)

Local Developments



The Army Basing Programme will locate an additional 4,000 army personnel and 3,200 dependants in Tidworth Community Area by 2020 with £1 billion investment from the Ministry of Defence throughout the county. This includes £20 million for school places alone

(4)

Wiltshire Council
Where everybody matters

Culture

Tidworth Community Area

Cultural Assets



Tidworth Community Area is home to two Iron Age hill forts, 92 scheduled monuments, 276 listed buildings and 14 venues hosting cultural programmes



Tidworth Community Area also has 3 Sites of Special Scientific Interest and 62 County Wildlife sites

(1)

Your Library



There are 3 libraries in Tidworth
Community Area. 33% of
residents are currently members
of the local library compared with
41% across Wiltshire. A total of
48,143 visits to libraries in
Tidworth Community Area were
recorded in 2015/16

Over 800 volunteers help out at libraries across Wiltshire including 42 in Tidworth Community Area



(2)

Local Engagement



4.5% of working people in Tidworth Community Area are employed in the arts, entertainment and recreation sector (3)

Local clubs and organisations promote cultural activities alongside other news and events on the Tidworth 'Our Community Matters' website which was accessed over 580,000 times in 2015/16. Across Wiltshire local information held on these sites was accessed almost 4 million times (4)



Priorities Over to you...



Voting

Your chance vote on priorities...



Children and young people

1.	Child poverty	72.29%
2.	Special educational needs and disability	50.6%
3.	Educational attainment	27.71%
4.	Mental and emotional health	62.65%
5.	Positive leisure time activities	21.69%
6.	Childhood obesity	30.12%
7.	Teenage pregnancy	4.82%
8.	Job prospects	13.25%





























Community safety

1.	Anti-social behaviour	43.68%
2.	Domestic violence	74.71%
3.	Alcohol and drug abuse	67.82%
4.	Protecting the vulnerable	71.26%
5.	Highway safety	11.49%
6.	Emergency planning	1.15%
7.	Social cohesion	11.49%





























Culture

1.	Participation in arts	36.05%
2.	Affordable access to cultural activities	51.16%
3.	Involvement in community events	74.42%
4.	Library use	51.16%
5.	Heritage and history	19.77%
6.	Diversity and social inclusion	34.88%
7.	Venues for cultural activities	19.77%



























Economy

1.	Employment opportunities	89.53%
2.	Training and skills	39.53%
3.	Apprenticeships and work experience	50%
4.	Inward investment	27.91%
5.	Support for existing businesses	20.93%
6.	Debt and financial inclusion	10.47%
7.	New business creation	55.81%





























Environment

1.	Wildlife and biodiversity	20.93%
2.	River quality	12.79%
3.	Recycling rates	31.4%
4.	Protecting the countryside	79.07%
5.	Flooding	6.98%
6.	Fly tipping and litter	83.72%
7.	Improving rights of way	54.65%





























Health, wellbeing and leisure

1.	Obesity	26.74%
2.	Mental health	87.21%
3.	Physical fitness and activity	26.74%
4.	Skin cancers	4.65%
5.	NHS Health checks and vaccinations	10.47%
6.	Healthy lifestyles	83.72%
7.	Support for carers	31.4%
8.	Breast feeding and post natal care	18.6%































Older people

1.	Dementia	15.29%
2.	Social isolation and loneliness	87.06%
3.	Support for carers	65.88%
4.	Independent living	12.94%
5.	Safeguarding the vulnerable	31.76%
6.	Positive activities	50.59%
7.	Avoiding emergency admissions	3.53%
8.	Poverty	20%



























Transport

1.	Road improvements	84.71%
2.	Reducing car use and traffic	18.82%
3.	Access to public transport	32.94%
4.	Cycling and walking	17.65%
5.	Speeding and road safety	67.06%
6.	Highway infrastructure	55.29%
7.	Air quality	4.71%
8.	Street cleaning	5.88%





























Our community and housing

1.	Impact of rebasing	63.95%
2.	Deprivation and poverty	70.93%
3.	Volunteering	5.81%
4.	Homelessness	16.28%
5.	Affordable housing	74.42%
6.	Diversity and inclusion	10.47%
7.	Community events and activities	12.79%
8.	Civic pride and participation	2.33%



























Action planning

What can we do together to make a difference here in the Tidworth area...



Closing remarks

Councillor Chris Williams Chair, Tidworth Area Board



